Presented By: Dean van den Heever

Landfolio Mobile Applications: Leveraging Esri Survey 123 & Esri Collector

Landfolio User Conference - 10 February 2023



Table of Contents

01

02

03

04

Listening to the Customer

Challenges facing the Surveyor

Technology Leveraged

Trimble Software, Hardware and ESRI ArcGIS Online

An Intergrated Solution

Landfolio and ArcGIS Online

Customer Benefits

Trimble and ESRI Integration



Listening to the Customer

Challenges facing the Surveyor



Challenges facing the surveyor



No internet access

Remote areas do not have internet access.



Need to capture information about the site

- Verify the coordinates of the claim or license.
- Assess the state of the coordinate beacons.
- Note any Illegal mining activities or encroachment on agricultural land.



Taking Photographic records

- Photographic records of field observations with coordinates, linked to the claim or license.
- Capture documents.



Technology Leveraged

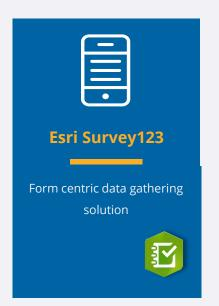
Trimble Software, Hardware and ESRI ArcGIS Online



Technology Leveraged



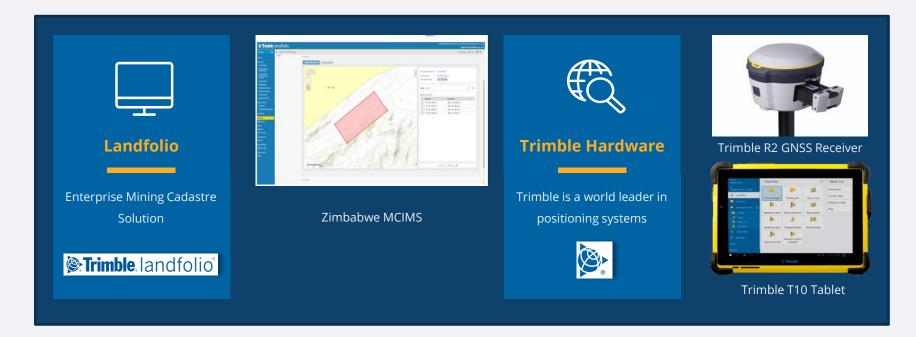






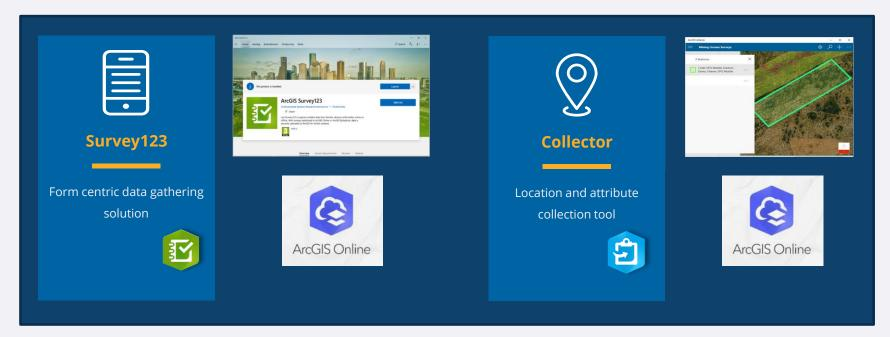


Trimble Products Leveraged





Esri software products used in the solution





An Integrated Solution

Landfolio and ArcGIS Online







Logical Data Flow





Customer Benefits by Leveraging our Solution

Trimble and ESRI Integration







Customer Benefits





M Improved Productivity

- Streamlined survey process
- Efficient data capturing of coordinates
- Linked attribute data and photographs



Greater Accuracy

- Improved data quality
- Increased precision



Seamless data flow

- Automated data transfer from Landfolio via ArcGIS online to the field devices
- Offline data capture in the field
- Automated data sync via ArcGIS online back to Landfolio





Thank You

Questions

For Questions or Feedback please contact: dean_vandenheever@trimble.com



© 2022 Trimble, Inc. All Rights Reserved.