Presented By: Mike Baumgartner

Landfolio North American Regional User Conference

Welcome, Corporate Update & Agenda























































Housekeeping

- 1 Please set phones to silent
- Washroom location
- 3 Coffee and lunch served here
- 4 Emergency evacuation procedures

GUEST WIFI: dmbf2nkw



The Trimble Mission Statement

Transforming the way the world works

By connecting the physical and digital worlds through hardware, software and services across <u>agriculture</u>, <u>construction</u>, <u>geospatial</u> and <u>transportation</u>.

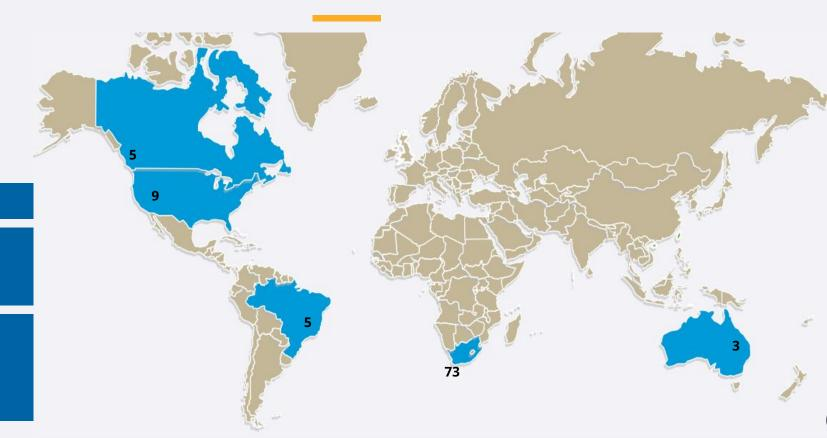




The Trimble Land Administration Mission Statement



Our Global Team



95 Staff

49 ProServ 31 R&D 10 G&A 5 Sales

Cape Town
Denver
Vancouver
Belo Horizonte
Brisbane
Remote

Our Management Team

Matt Delano



GM, Land AdministrationLand Surveying
Denver
20 years



Managing Director, Landfolio

BSc (Hon) Geology

Cape Town

24 years

Bill Feast



Director, North America MSc Geology Vancouver 23 years

Mike Baumgartner



Nicholas Holleman

Head of R&D BSc Geology, Computer Science Cape Town 10 years

Jill Urban-Karr



Key Account Manager

BSc Geography
Remote, Texas

17 years

Glenn Matthews



Director, Sales BSc GIS Cape Town 16 years

Jaco Crafford



Director, Pro Services

Masters GIS

Cape Town

16 years

Jonathan Davids



Director, Technical Services

MBA, BSc Geomatics

Cape Town
20 years

Rogerio Castejon



Director, Latin America MSc Computer Science, BSc Geol Belo Horizonte 12 years

Toby Mills



Head of Product BSc (Hons) Geology Cape Town 22 years

Althea Wicomb



PX Partner
Diploma. Human Resources
Cape Town
4 years

Yolande Mellet



Financial Controller

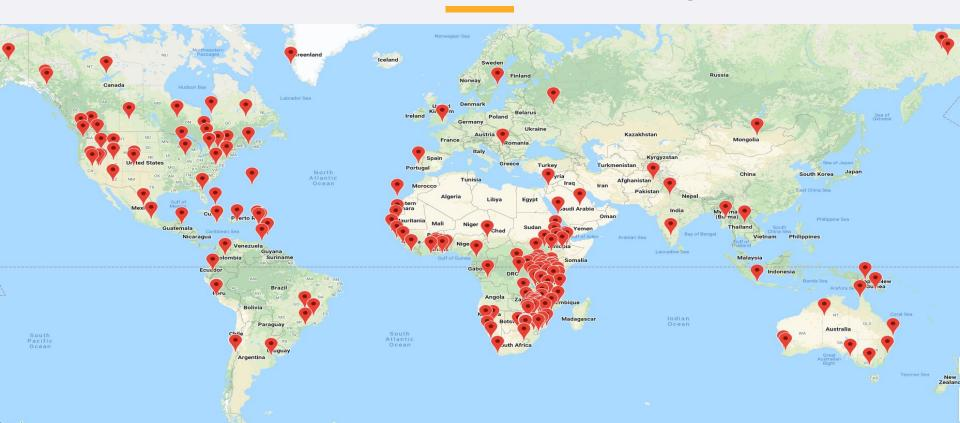
BCom (Accounting)

Cape Town

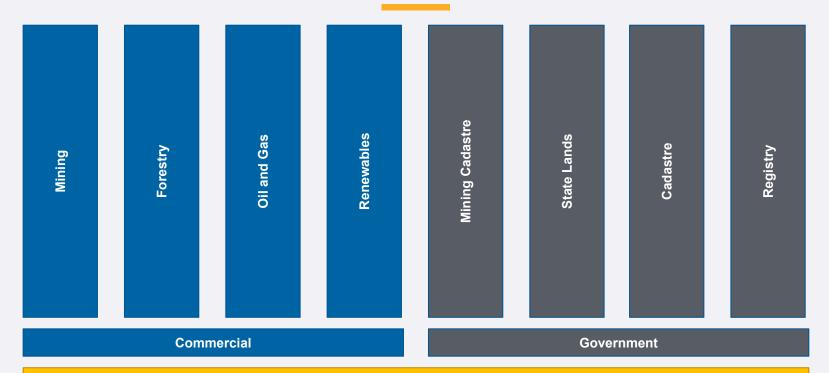
3 years



Our User Community

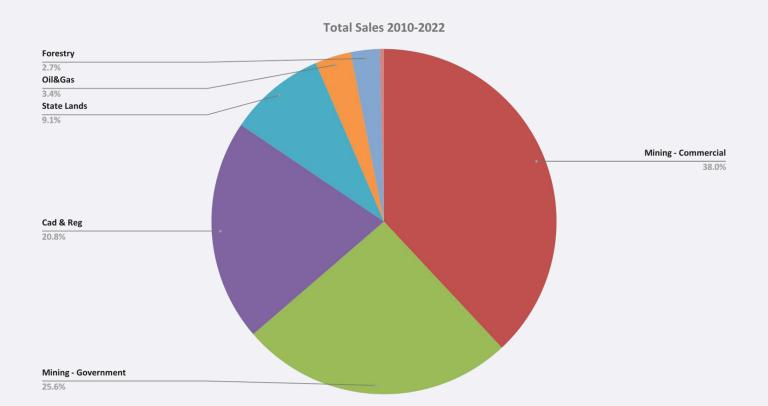


Our Customer Segments



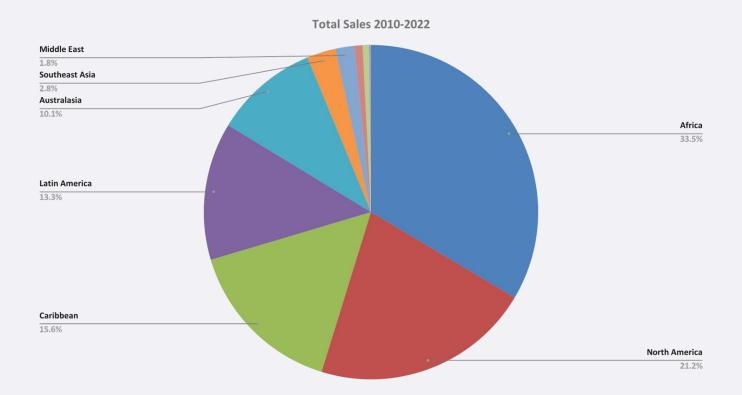


Our Customer Segments By Sales



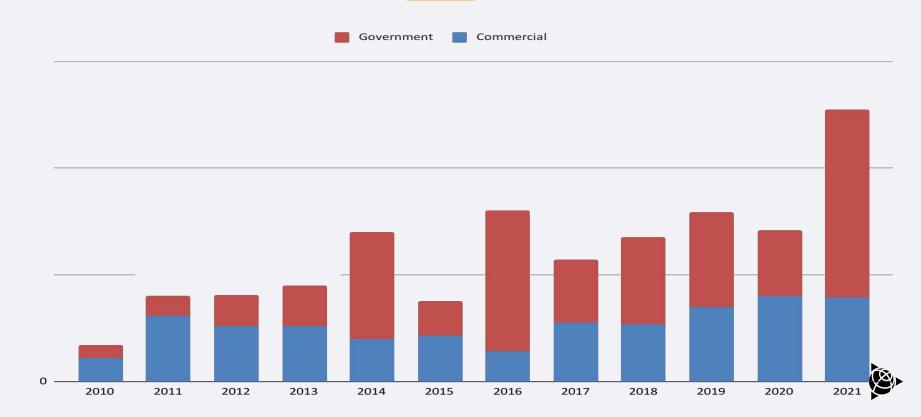


Our Sales by Region





Our Financial Performance



Day 1 Agenda

Morning

01

02

03

04

05

06

Scot Anderson, Hogan Lovells

The Use of Land for Resource Development: A Once and Future ESG Framework

Nick Holleman, Trimble

What's New in Landfolio (7.0 and 7.2)

Phil Cramer, Trimble

Landfolio & Mobile Integration with Esri Survey 123

Mark Woloszyk, WhiteStar

WhiteStar data and service update

Nick Holleman, Trimble

Introduction to Landfolio Framework

Phil Cramer, Trimble

Landfolio & Reporting Dashboards



Day 1
Agenda

Afternoon

01

02

03

04

05

06

Peter Will, Esri

Esri ArcGIS Pro for Natural Resources

Mike Baumgartner, Trimble

Property Tax Management in Landfolio

Nick Holleman, Trimble

Landfolio Framework Showcase: Botswana e-Gov Portal

Jessica Joshi, RCI

The use of Landfolio for integrated Water Rights Management in Nevada

Leon Thornton, Trimble

Integration Toolsets

OPEN FORUM



Day 2 Agenda

Morning

01

02

03

04

Mike Baumgartner

Configuration and Import of Structured Data

Adrian Pietersen

Workflow and Business Rule Enhancements

Bill Martin

User Interface Controls: Refresher & New Functionality

Mike Baumgartner

Authoring Maps in Landfolio



Day 2 Agenda Afternoon

01

02

03

04

Phil Cramer

Embedded Reports in Business Records

Heather Judd

Managing Alerts through Action Notifications, Distributed Reports and Discussions

Mike Baumgartner

Shape Sync Tool Setup, Configuration and Operation

OPEN FORUM





Thank You

